

All tax maps are referenced to the New York State Plane Central Coordinate System using the 1983 North American Datum. Property lines have been registered to 1991-92 Tompkins County Digital Planimetric Base Map, and, as a result, dimensions and acreages may vary from legal descriptions. For complete legal descriptions or conveyances, please refer to the appropriate deeds and surveys.

the accuracy or completeness of the information portrayed. The end user of these maps agrees to accept the data "as is" with the full knowledge that errors and omissions may exist, and to hold harmless the County for any damages that may result from an

inappropriate use of these maps.

Special Districts Municipality 91 6-1-3 Military Tract/Watkins & Flint Lot Number Block Limit External Tax Map Block Number

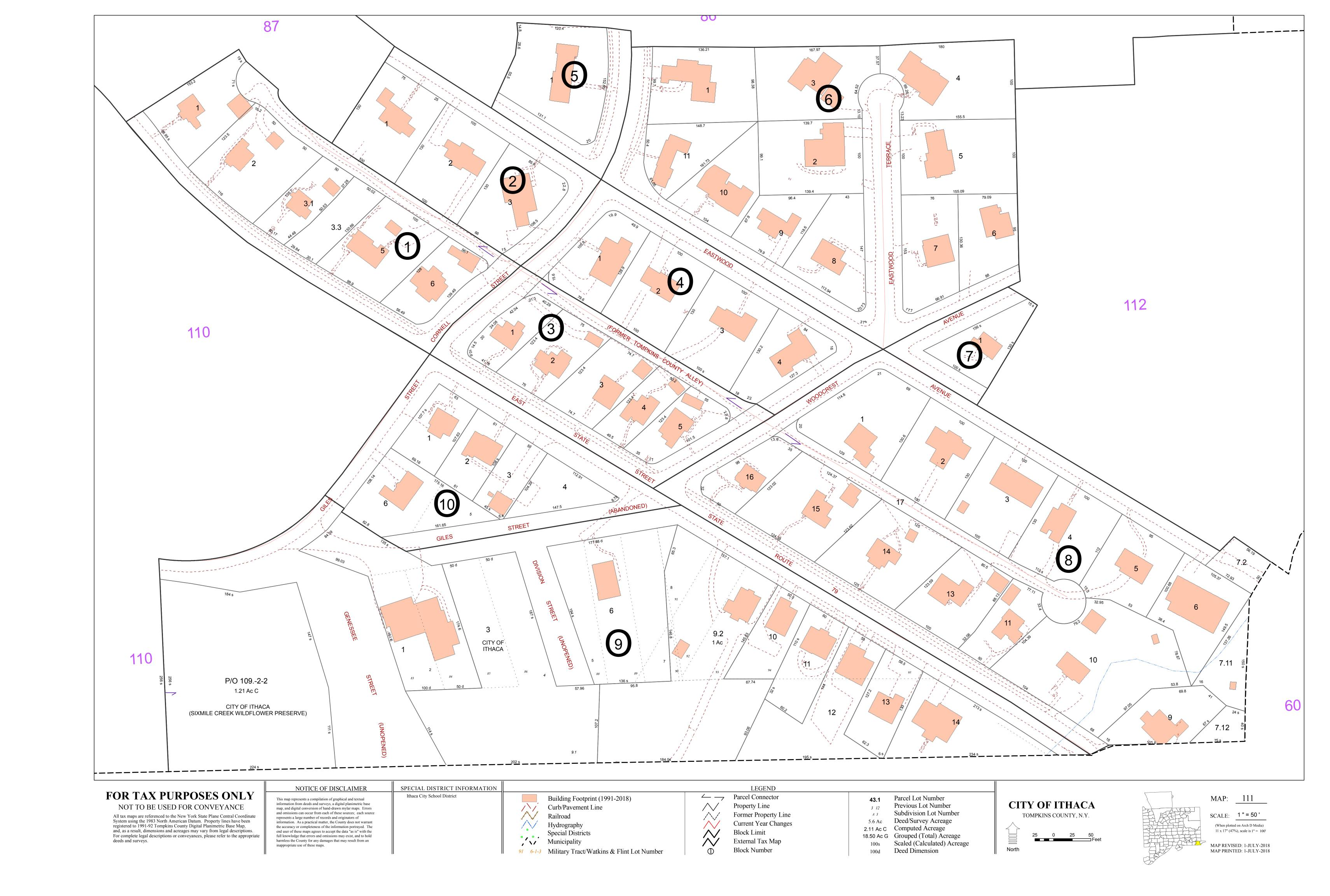
18.50 Ac G Grouped (Total) Acreage Scaled (Calculated) Acreage **Deed Dimension** 100d

North



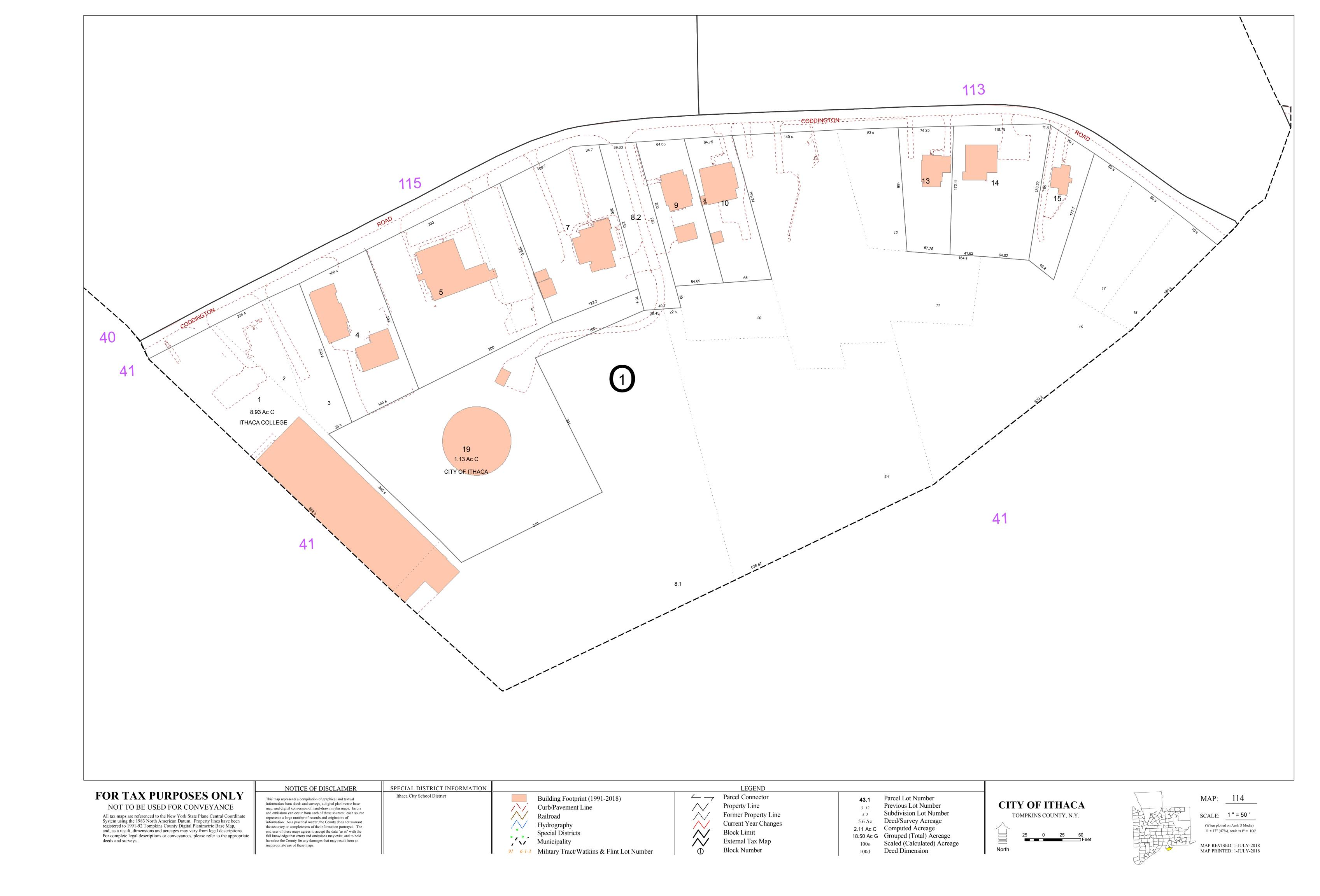
MAP REVISED: 1-JULY-2018

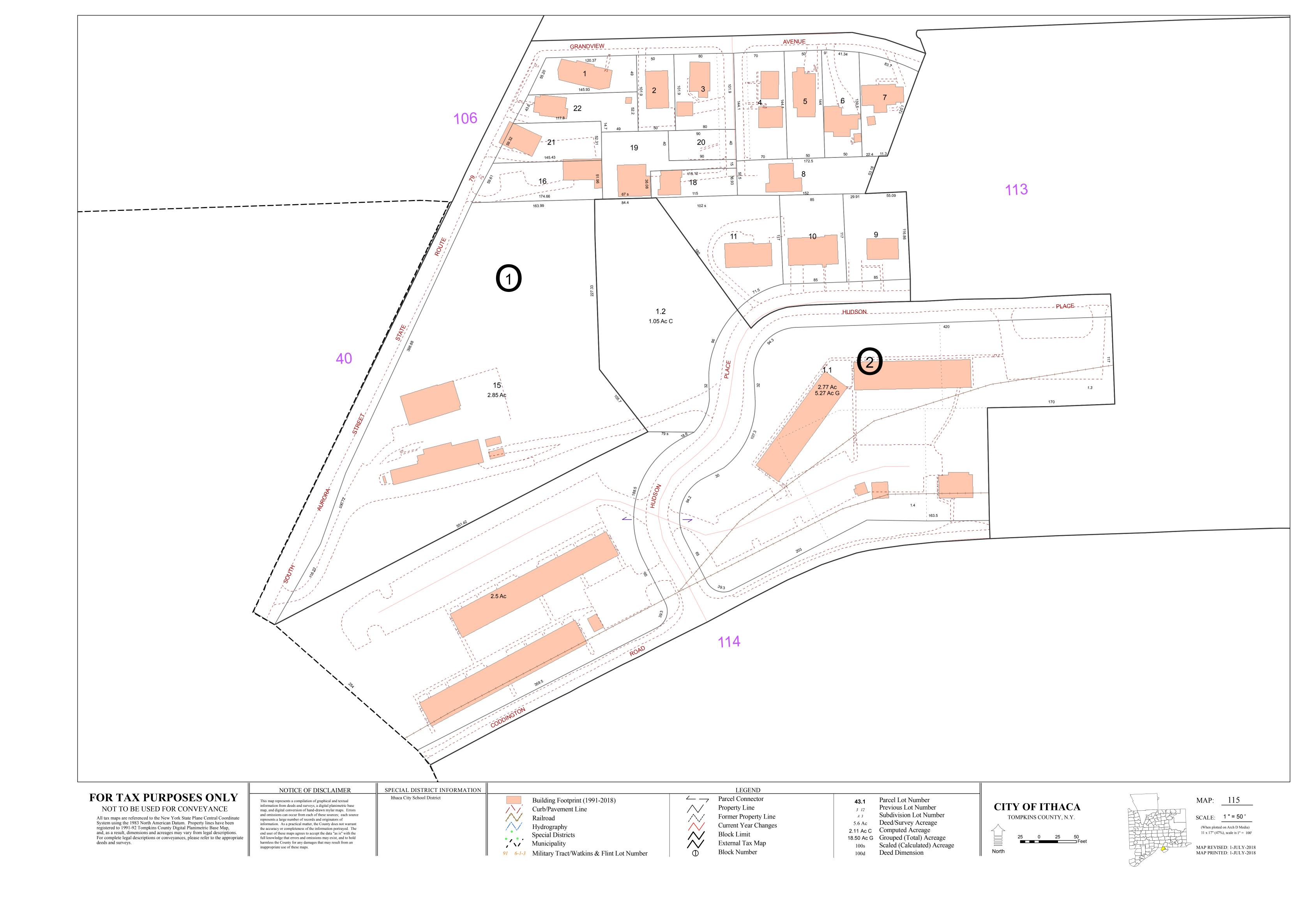
MAP PRINTED: 1-JULY-2018

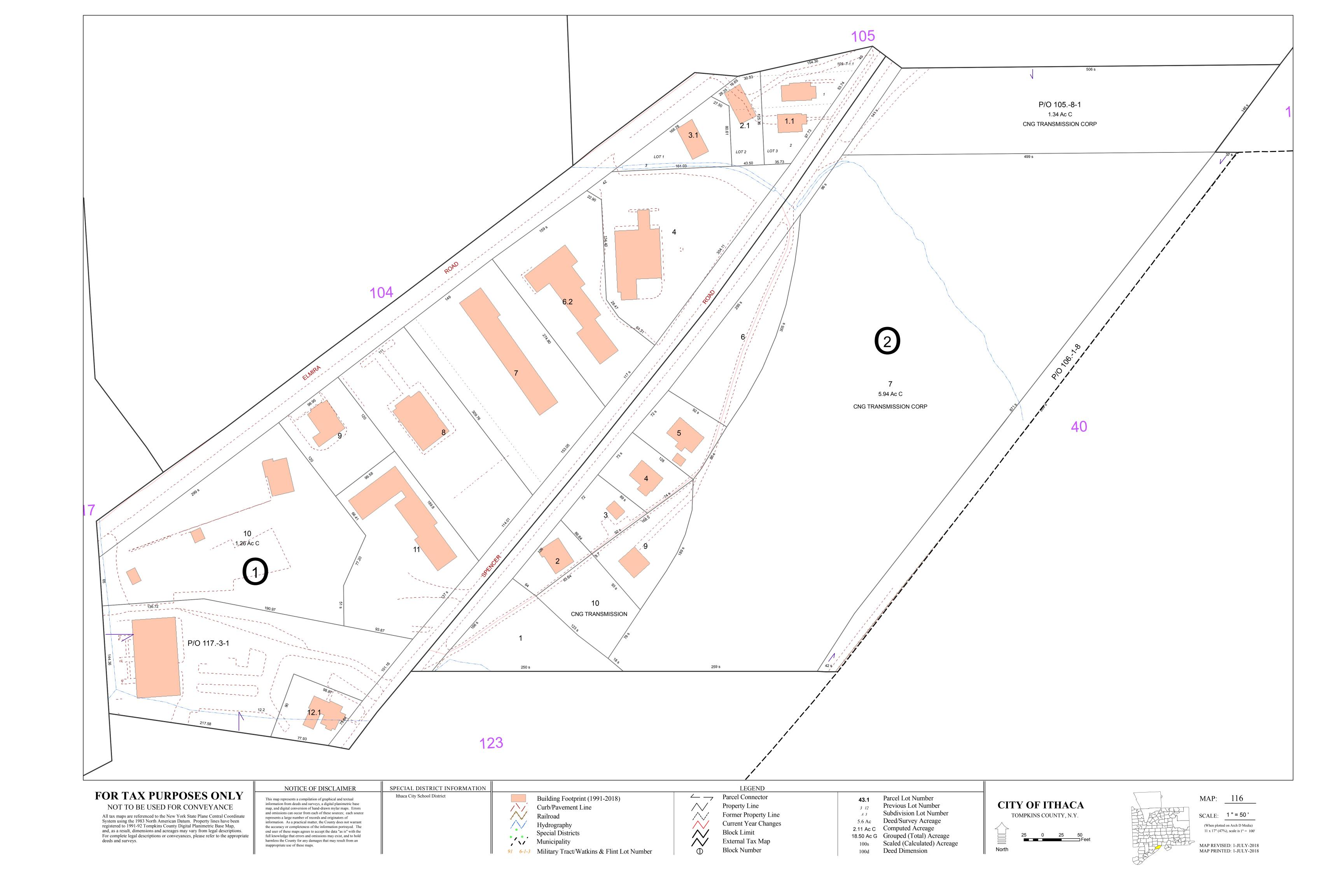


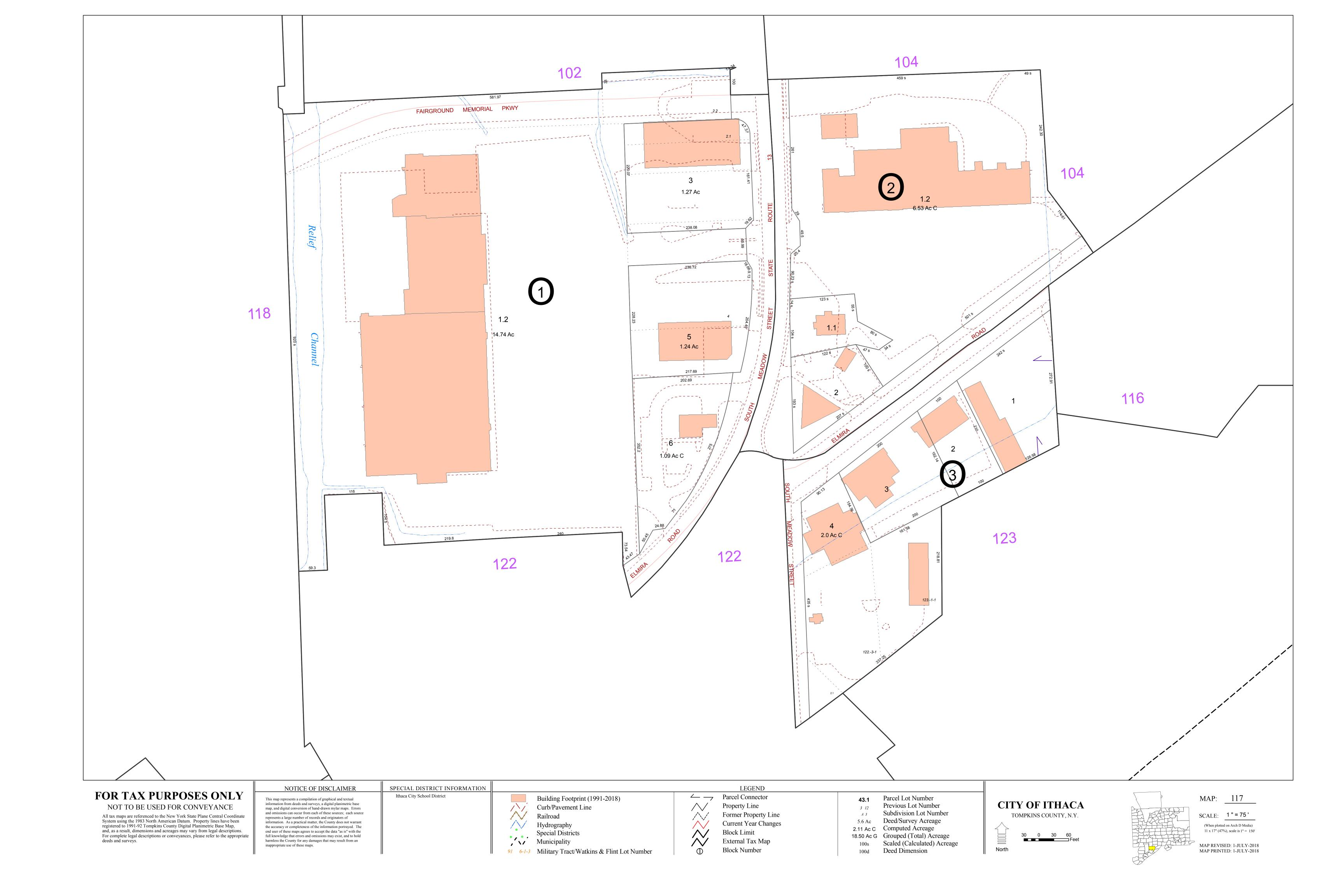


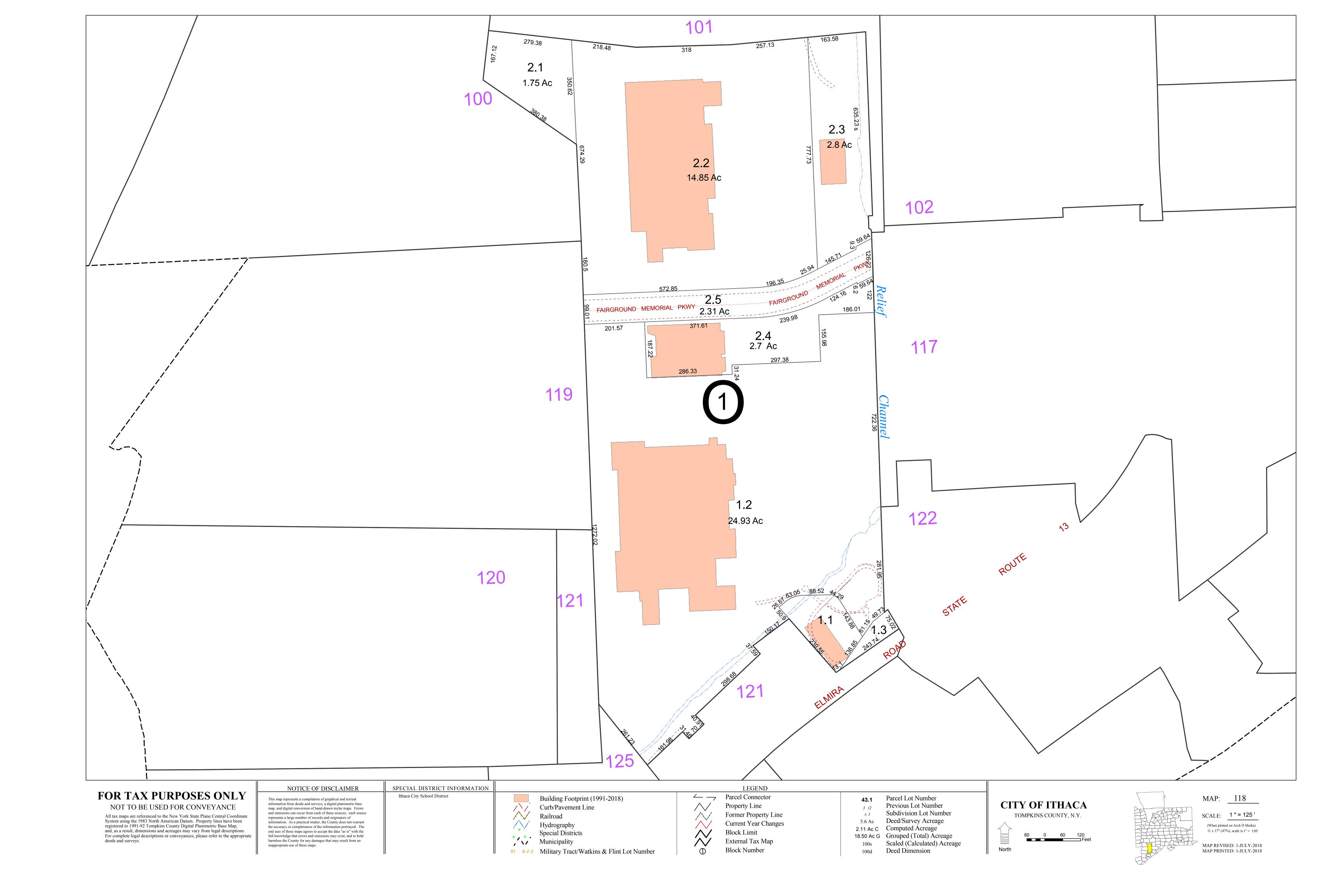


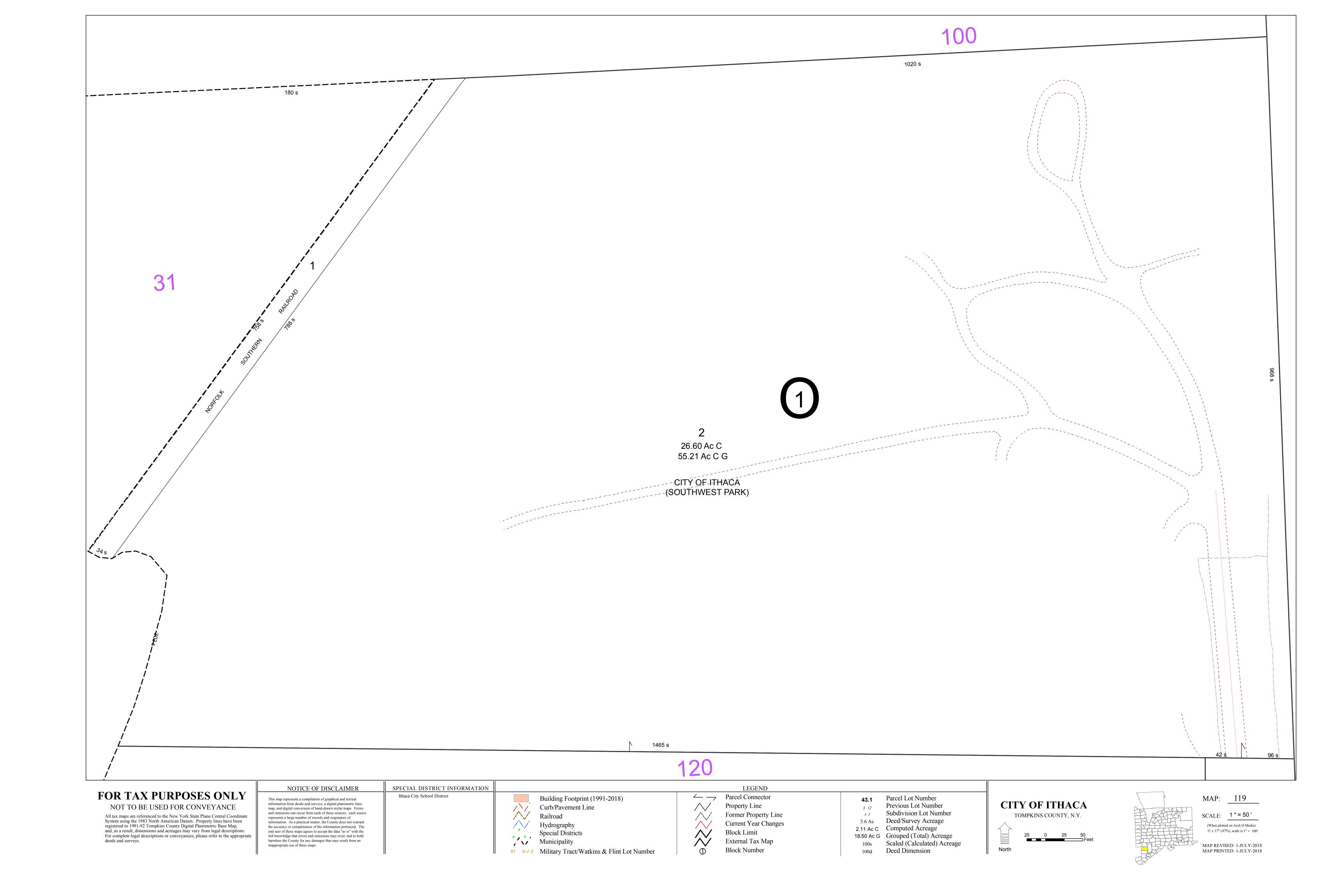


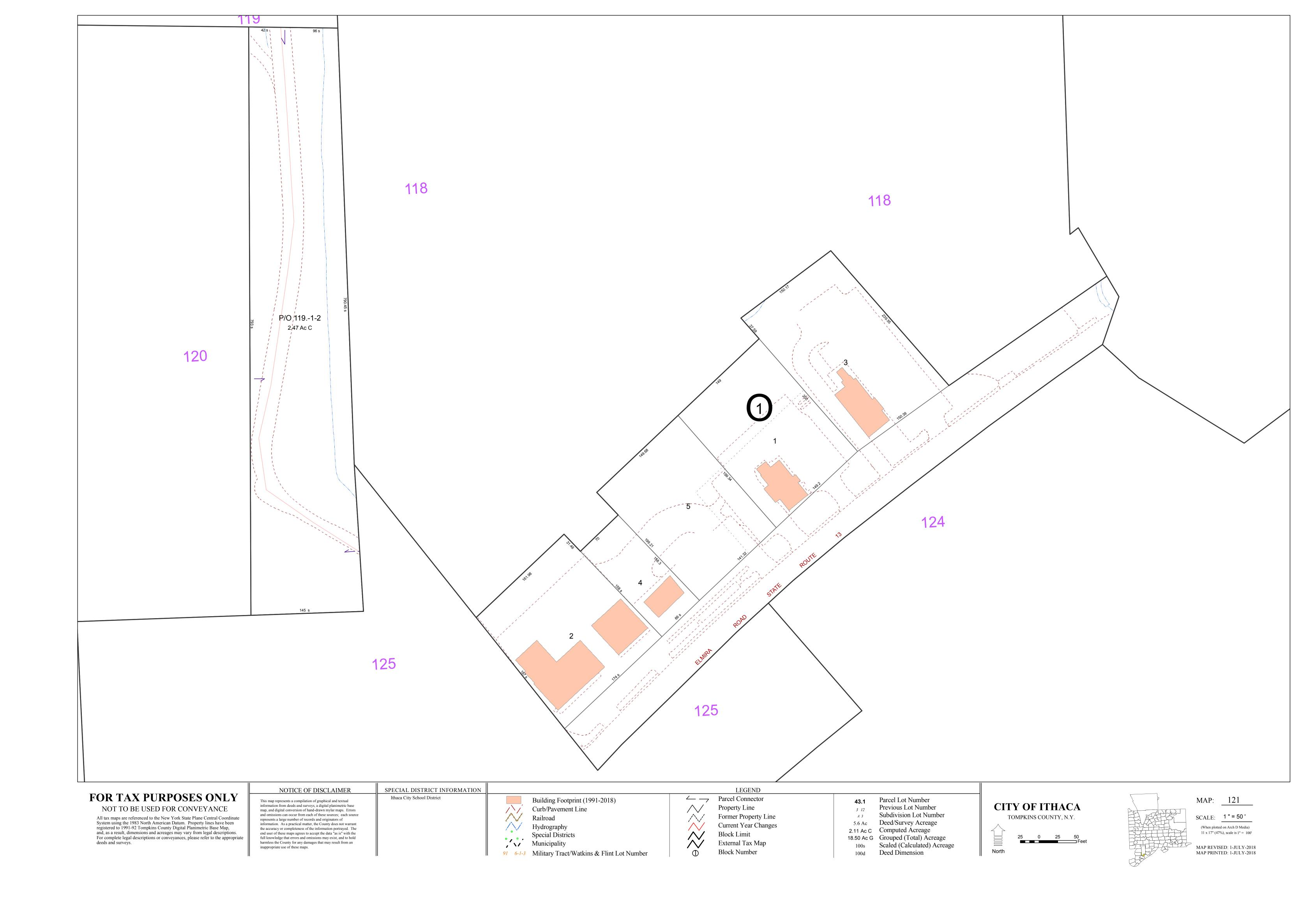


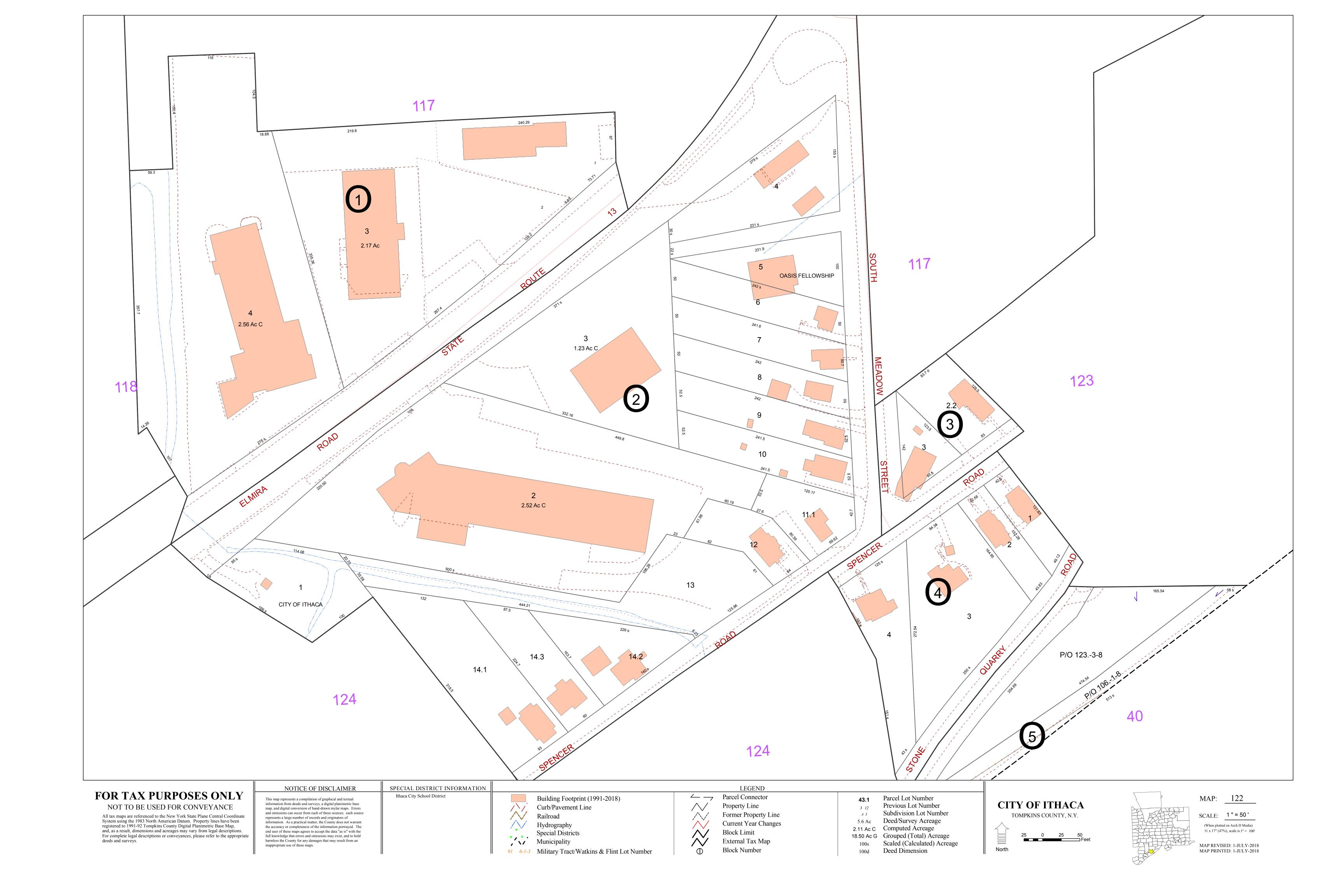


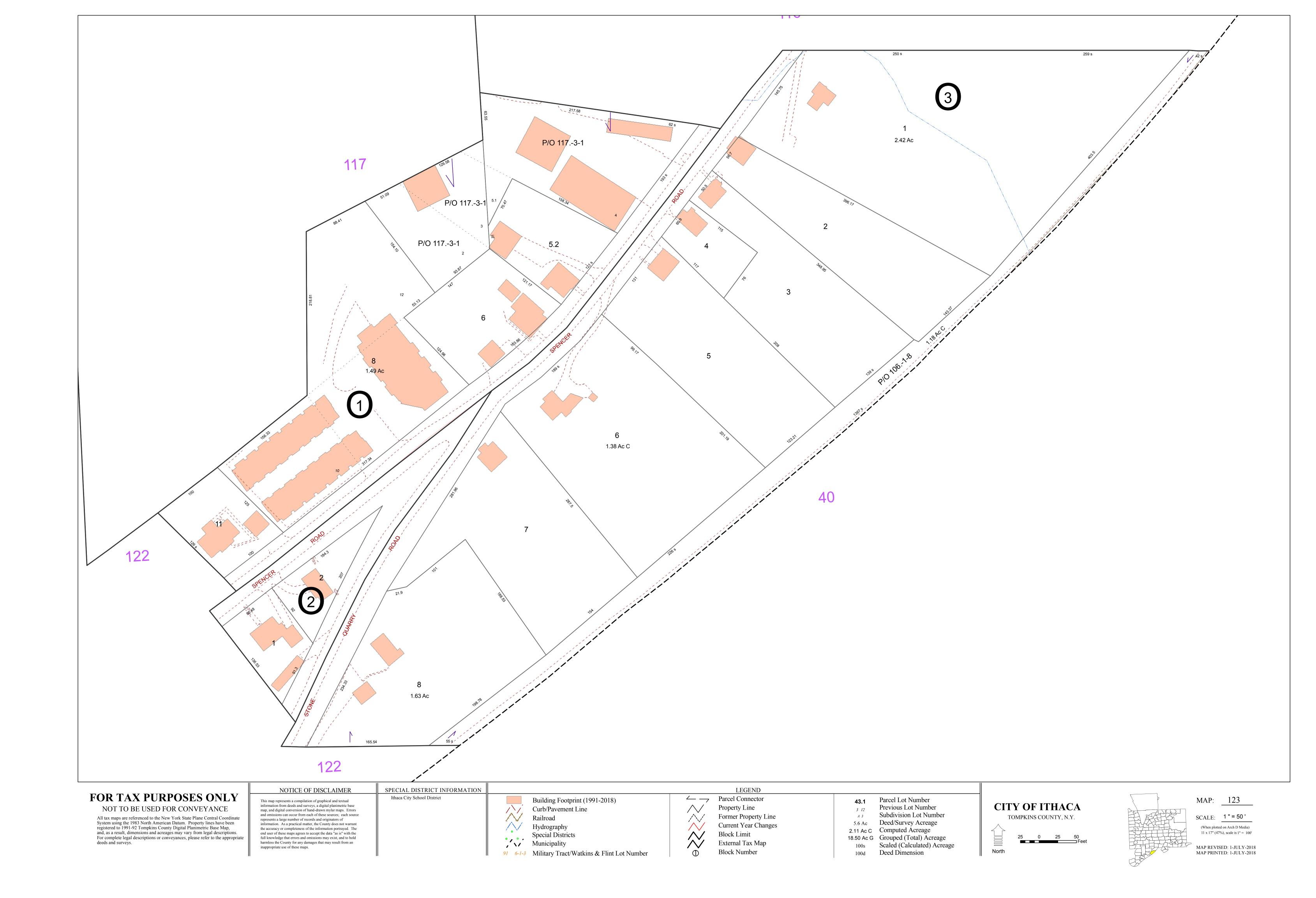




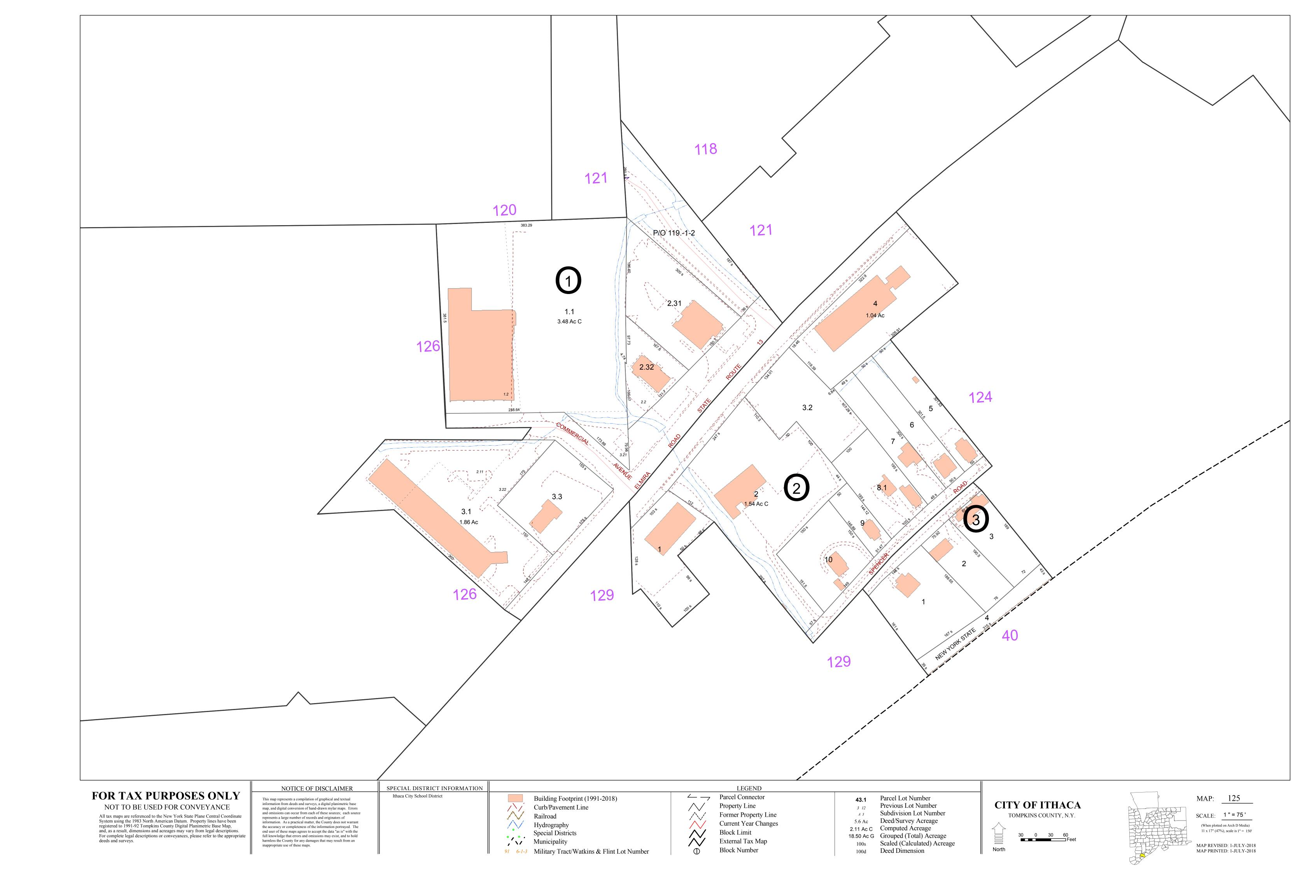


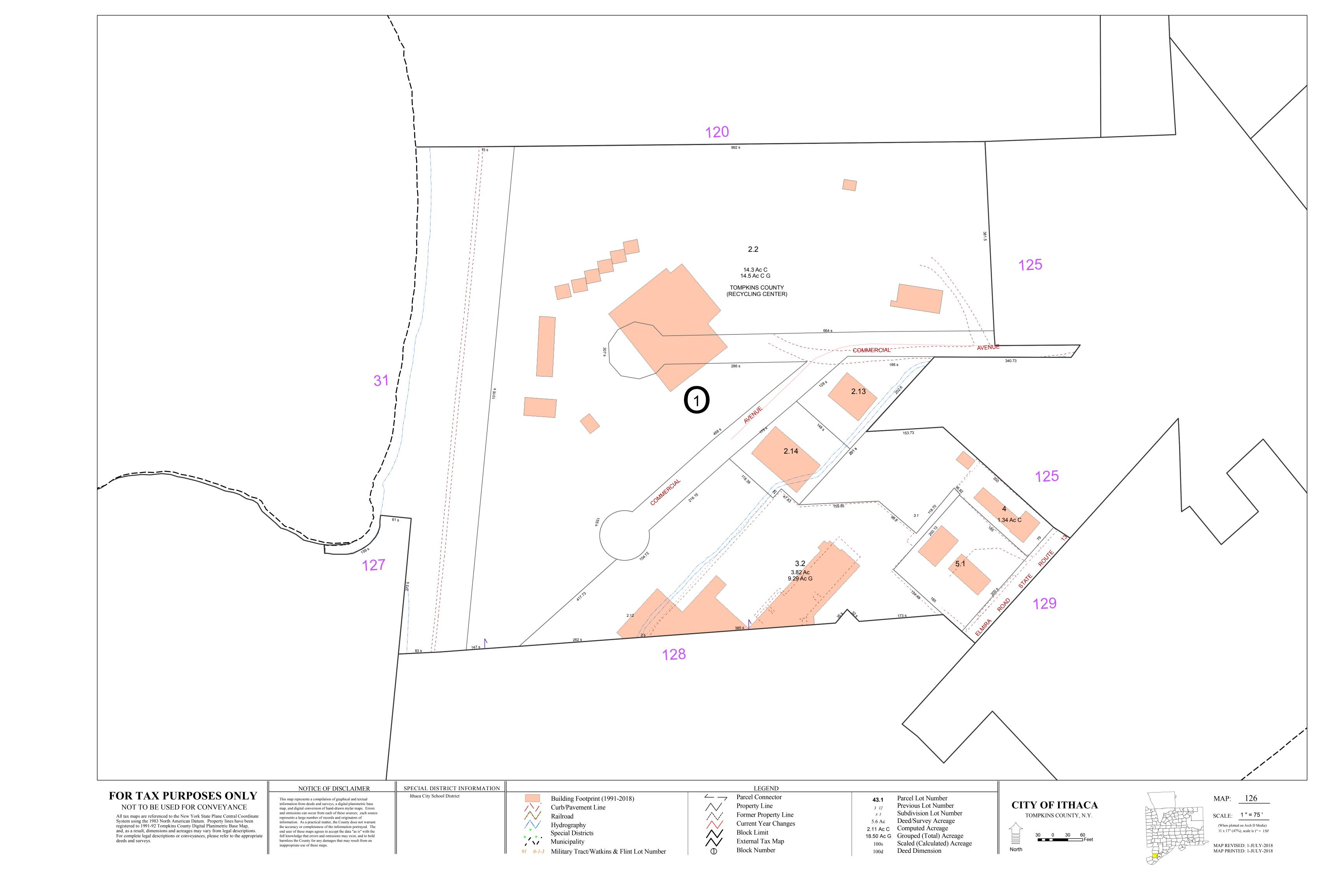


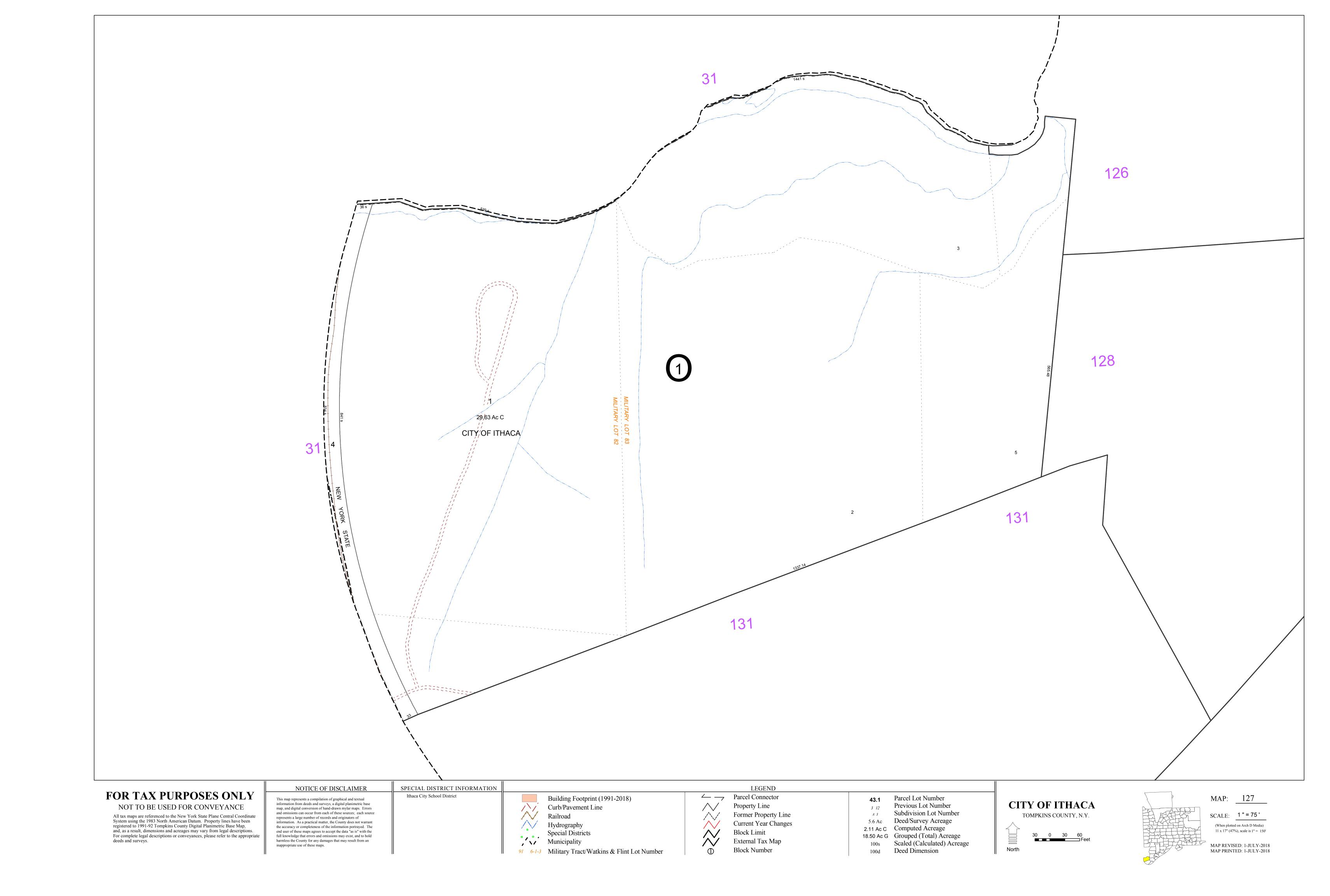


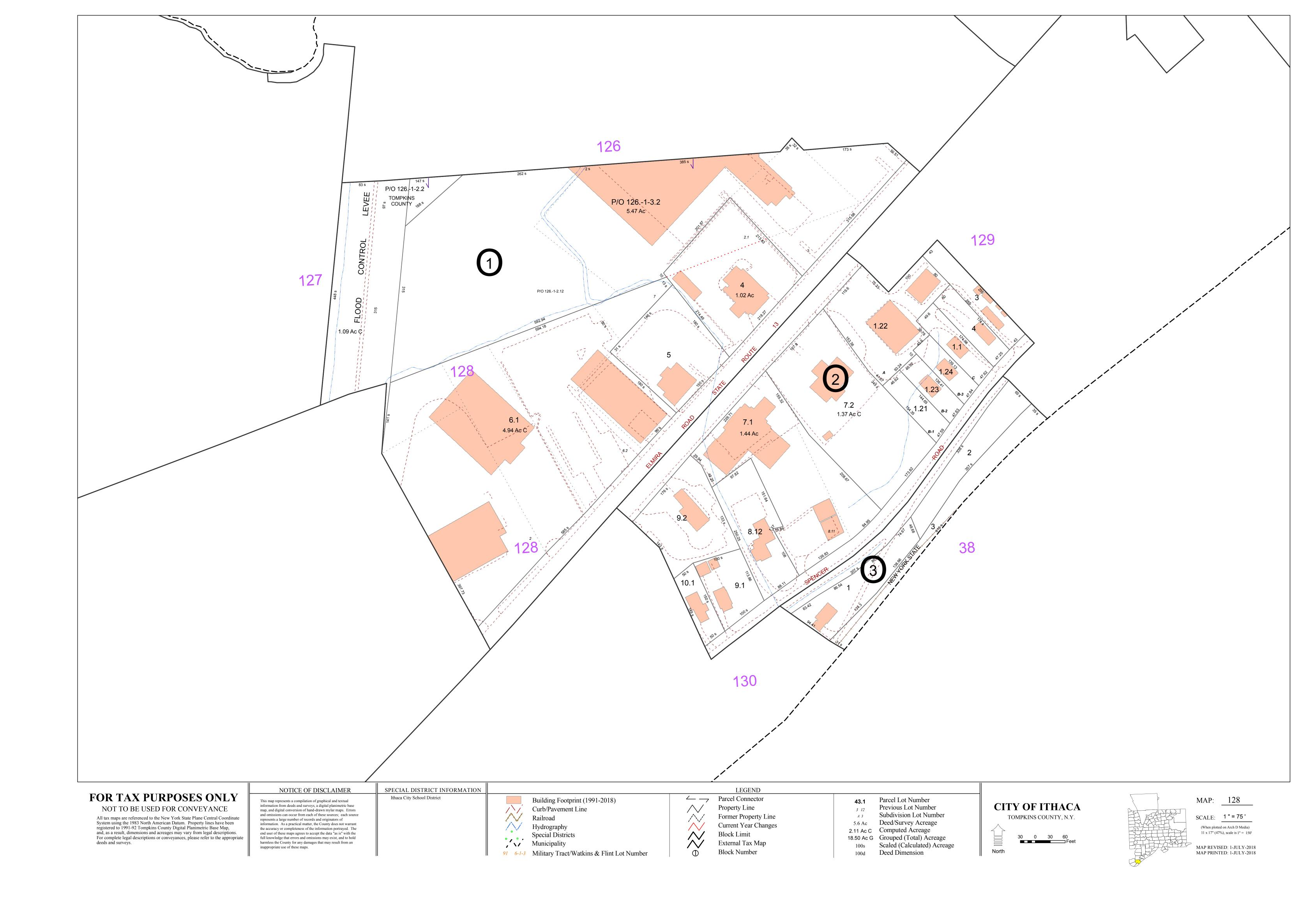




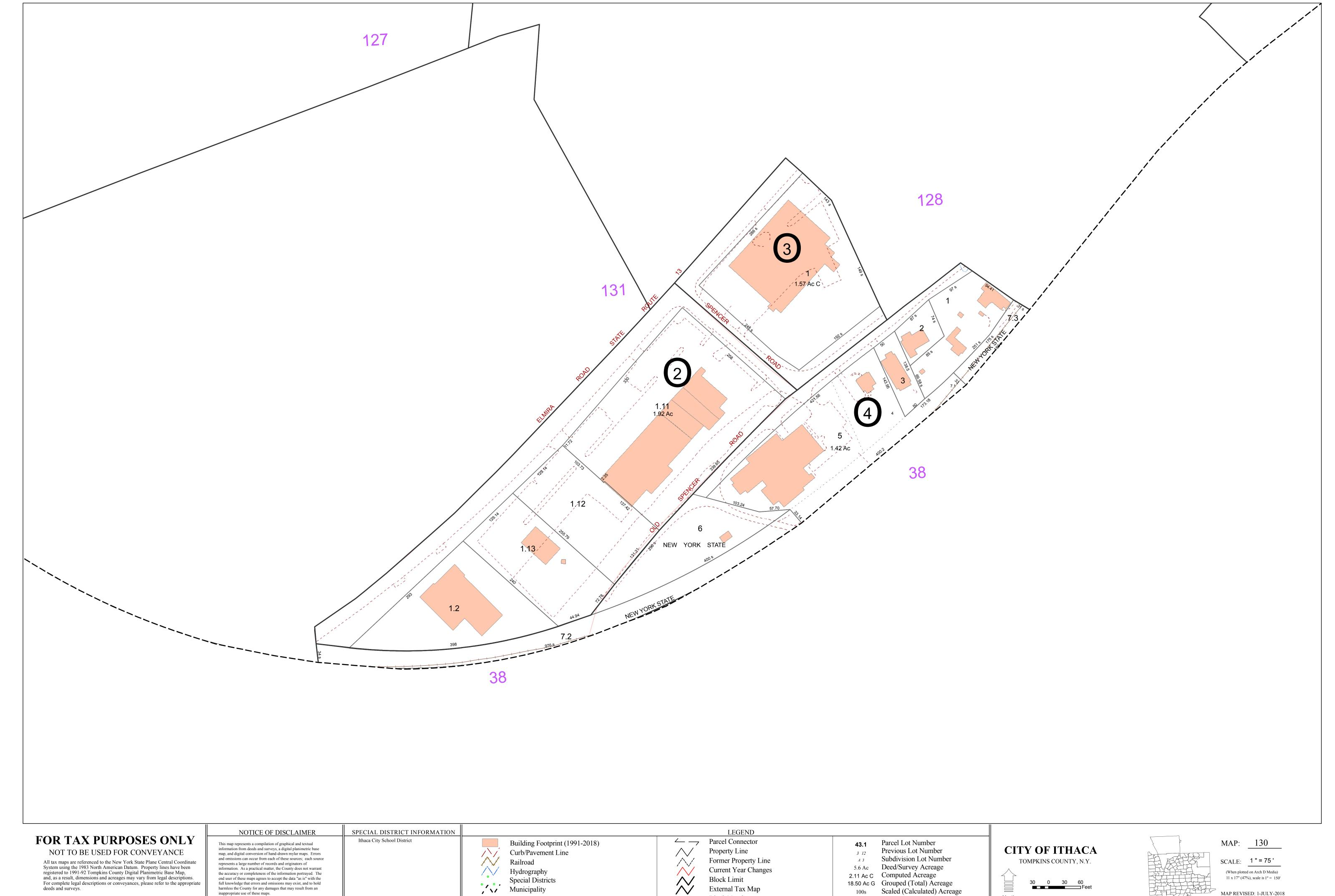












and, as a result, dimensions and acreages may vary from legal descriptions.

For complete legal descriptions or conveyances, please refer to the appropriate deeds and surveys.

Municipality 91 6-1-3 Military Tract/Watkins & Flint Lot Number External Tax Map Block Number

Scaled (Calculated) Acreage Deed Dimension 100d

North



MAP REVISED: 1-JULY-2018 MAP PRINTED: 1-JULY-2018

