





Nodal Development

Tompkins County Council of Governments

December 12, 2019

What Is Nodal Development?

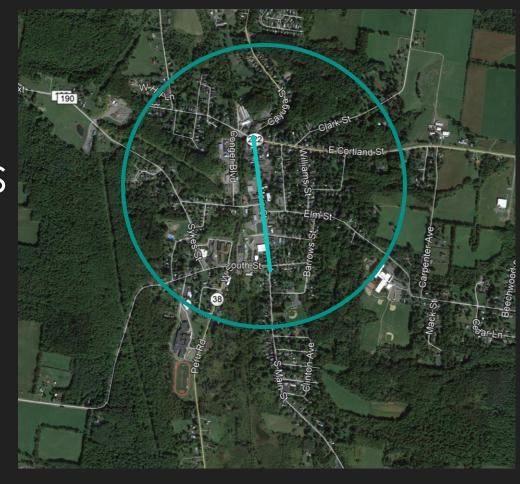




- o Focus new development in:
- Existing centers
- Served by viable infrastructure
- Higher density, mixed-used development
- Employment and housing in close proximity
- Viable for transit, biking and walking

One Concept – Different Names

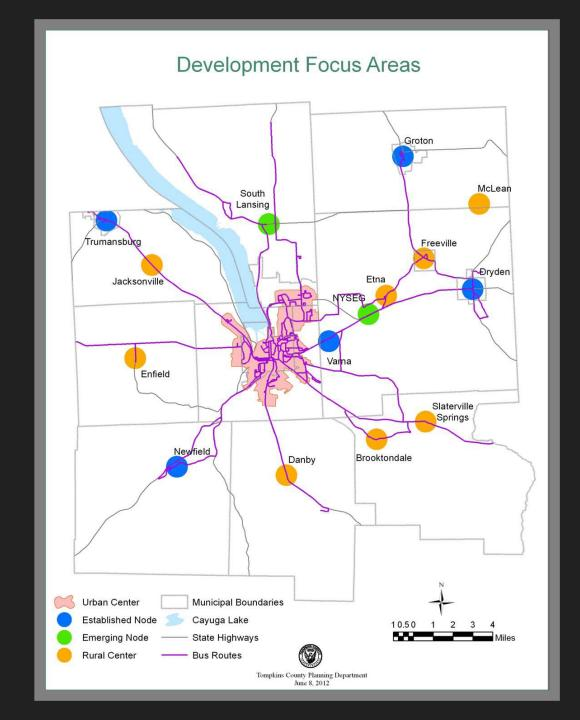
- ✓ Nodal Development
- Development Focus Areas
- ✓ Traditional Village/Hamlet
- ✓ Smart Growth
- New Urbanism



Development Focus Area Strategy

- CS
- Urban Center
- Established Node
- Emerging Node

Rural Center



Development Focus Areas Strategy Vision

- ✓ For 50+ years, 2/3 of development happened outside of the city and villages
- ✓ Our goal is to 'flip the script'

Direct Benefits

- Community
 - Walkable neighborhoods
 - ✓ Local businesses supported
- Affordability
 - ✓ Higher densities reduce housing costs per unit
 - ✓ Infrastructure costs shared by more people
 - ✓ Lower tax rates



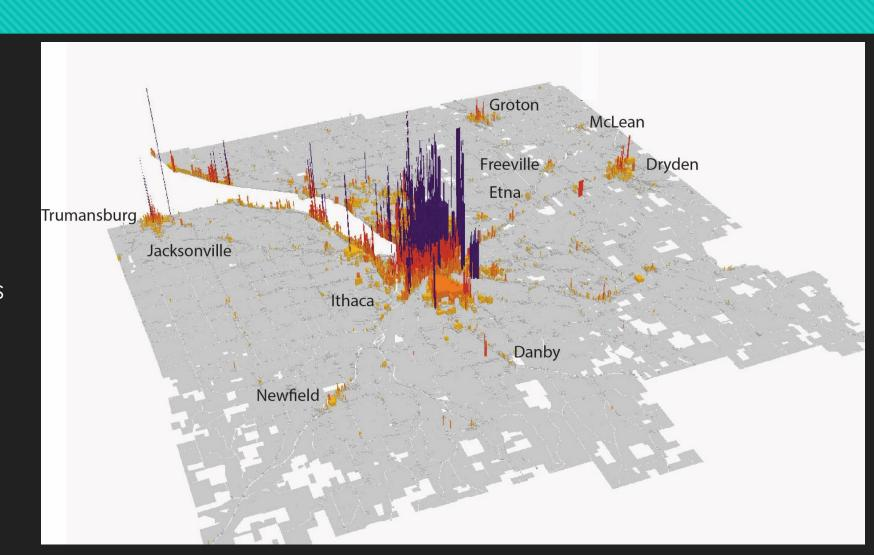
Taxable Value per Acre

Historic Village and Hamlet form is efficient

Creates high value in a concentrated land area


Can be served by higher levels of infrastructure

By design efficiency creates sustainability



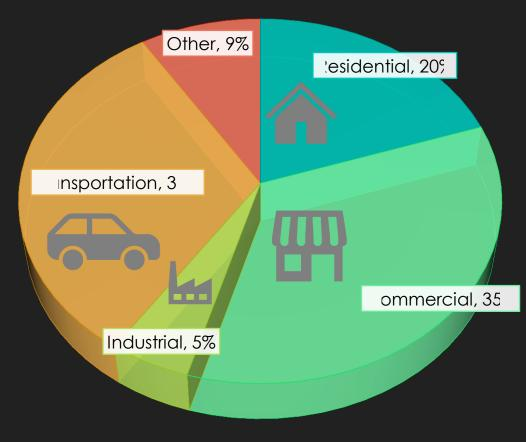
Secondary Benefits

- ✓ Walking, biking and transit
 - Improved health
- Reduced pressure to develop agricultural and natural resources
 - Protect rural character and scenic resources

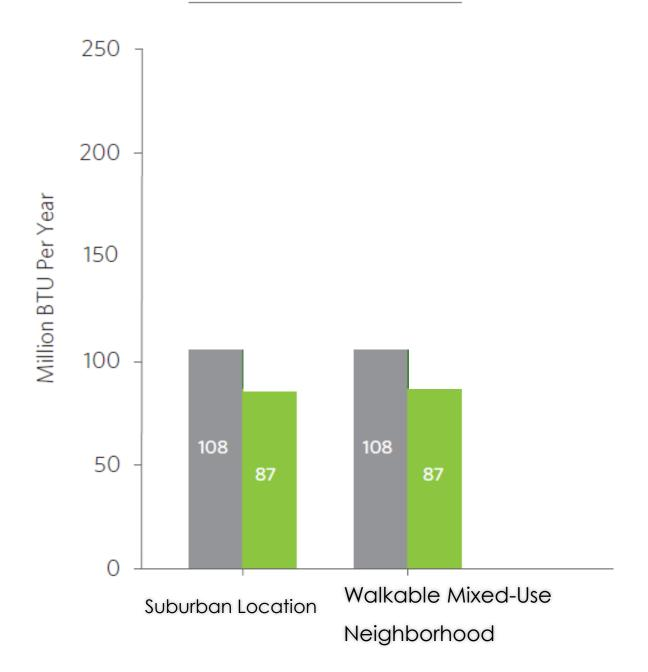


Nodal Development and Sustainability

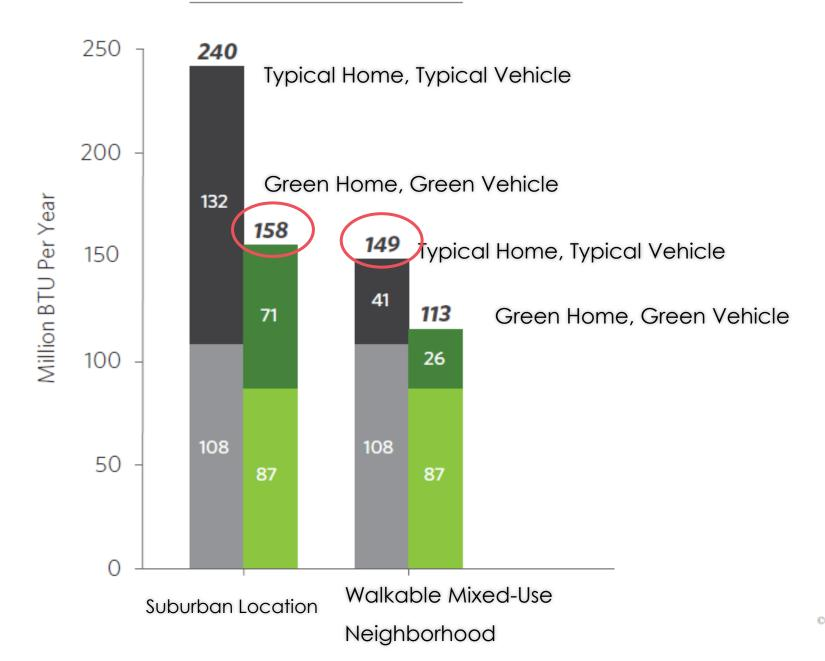
- Improved resiliency and adaptability
- Reduced energy use
- Reduced greenhouse gas emissions

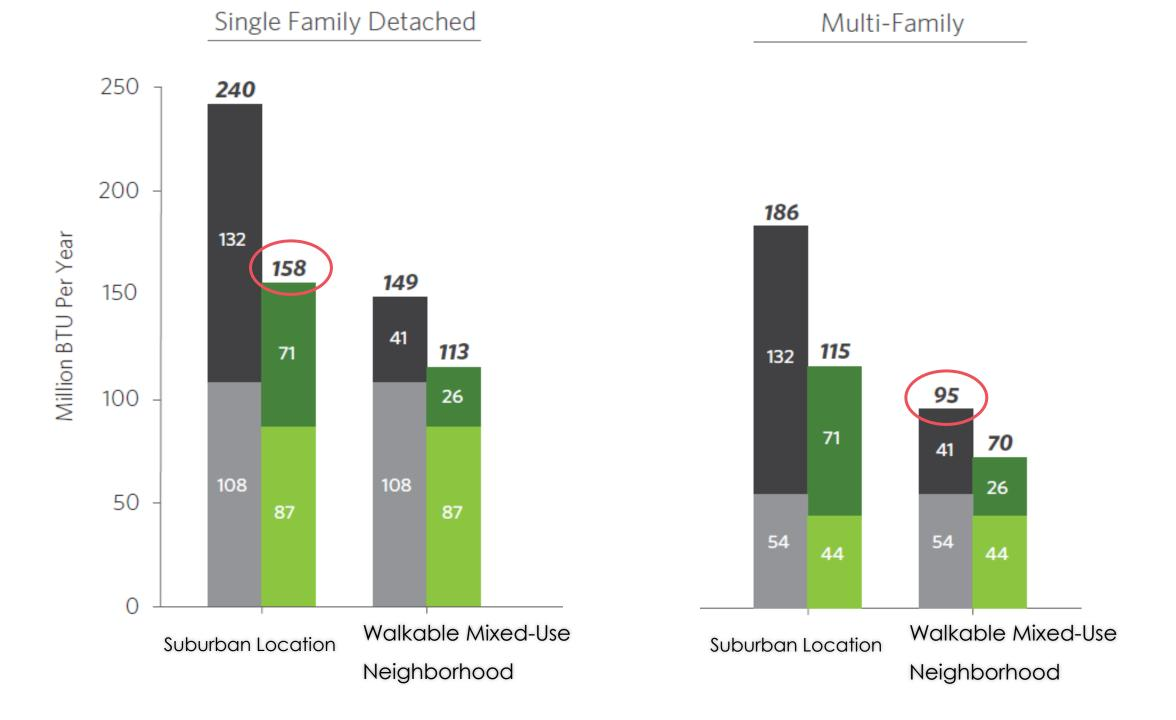


Tompkins County 2014
GHG EMISSIONS INVENTORY(MTCO2E)



Single Family Detached





Nodal development and housing demand

- Baby boomers downsizing
- Young adults seeking mixed-use neighborhoods
- ✓ Smaller Households
- Growth in household incomes flatter
- Growing pressure to reduce energy use and greenhouse gas emissions

Local government actions: Land Use

- Regulations in nodes
 - Encourage small lots
 - Allow missing middle housing types
 - Mix uses vertical or horizontal
 - Establish design standards walkability & character
- Define a distinct edge around nodes

Local government actions: Infrastructure

- Maintain water and sewer infrastructure
- Provide walkability in nodes
- Support walking and biking connections to nearby development
- Do not extend infrastructure far from nodes

Thank you!

David West <u>DWEST@tompkins-co.org</u>

Joan Jurkowich <u>JJURKOWICH@tompkins-co.org</u>

Tompkins County Department of Planning & Sustainability 607-274-5560